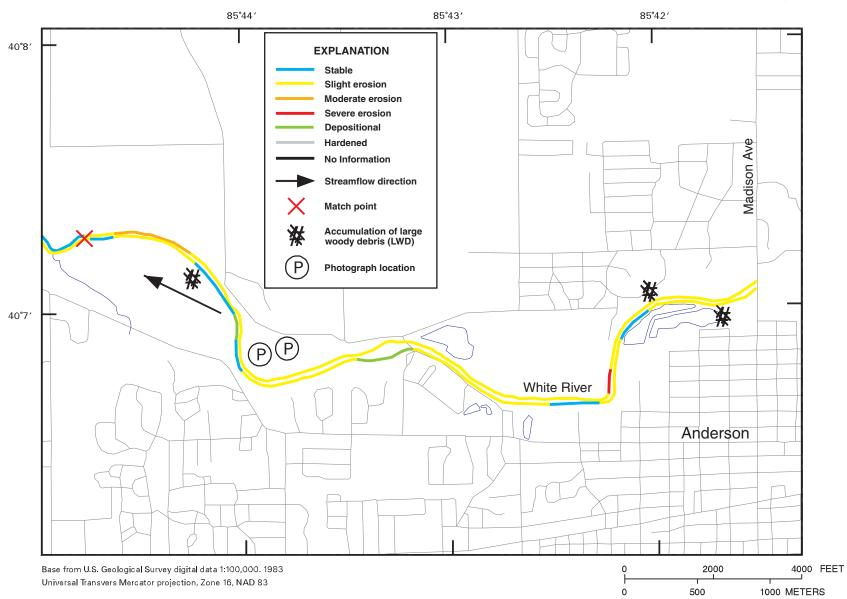
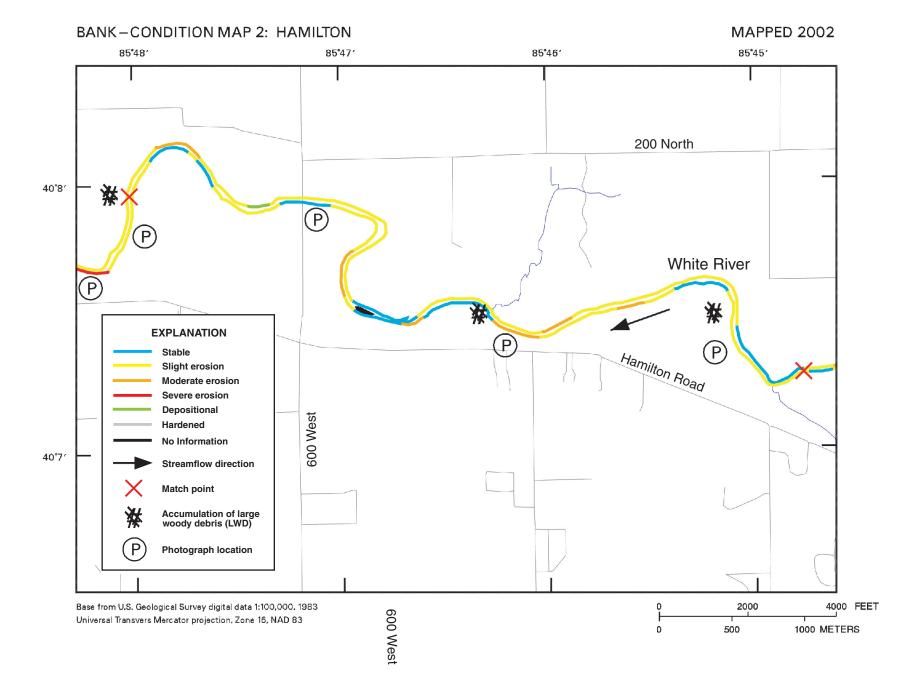
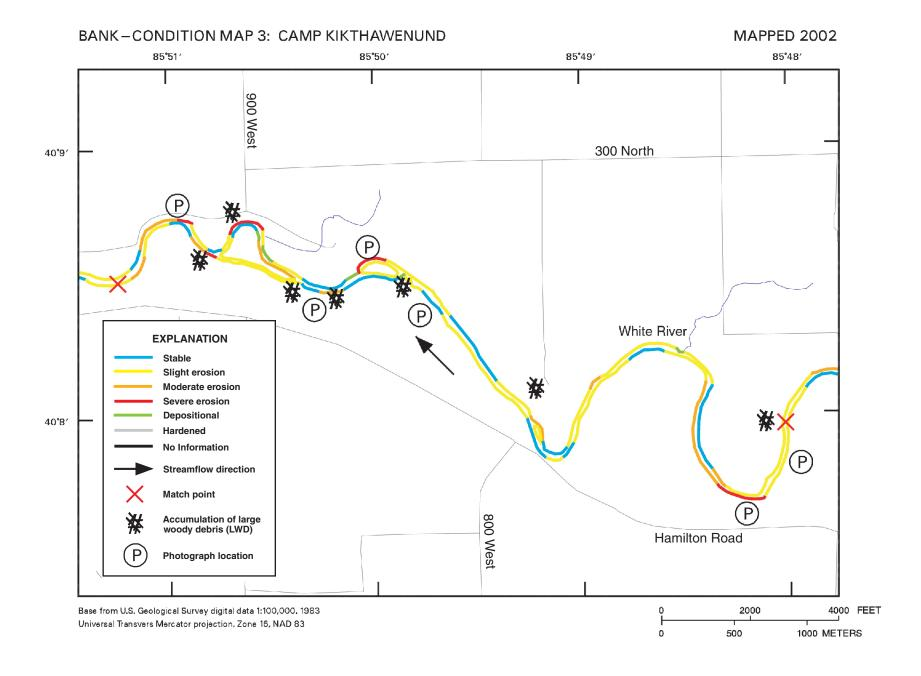


Index of Bank-Condition Maps







Base from U.S. Geological Survey digital data 1:100,000. 1983

Universal Transvers Mercator projection, Zone 16, NAD 83

Photograph location

2000

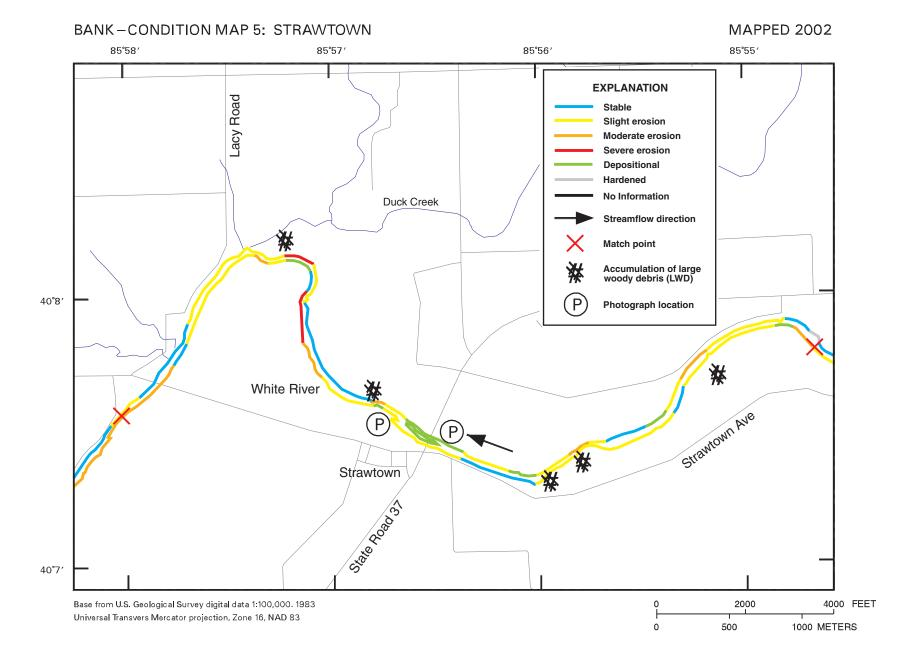
500

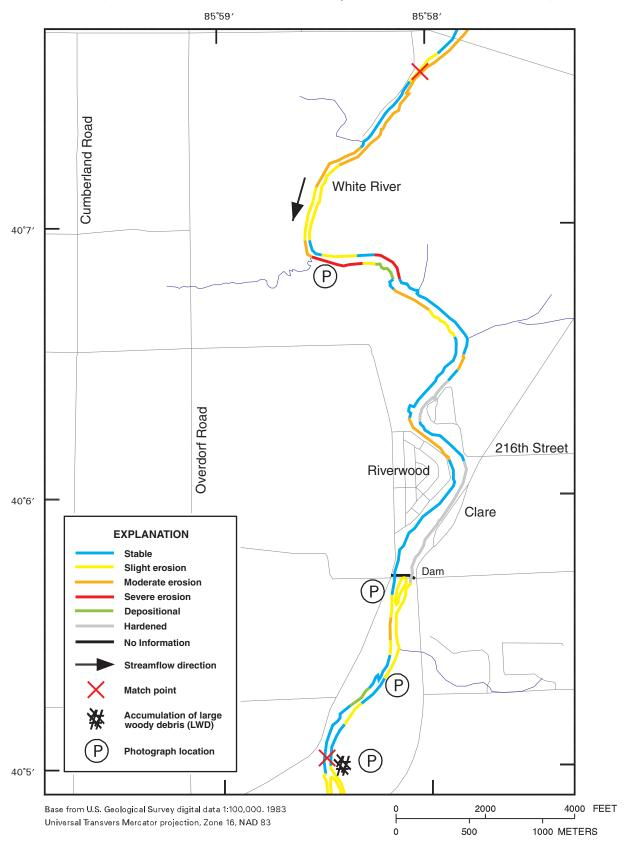
0

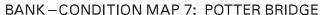
0

4000 FEET

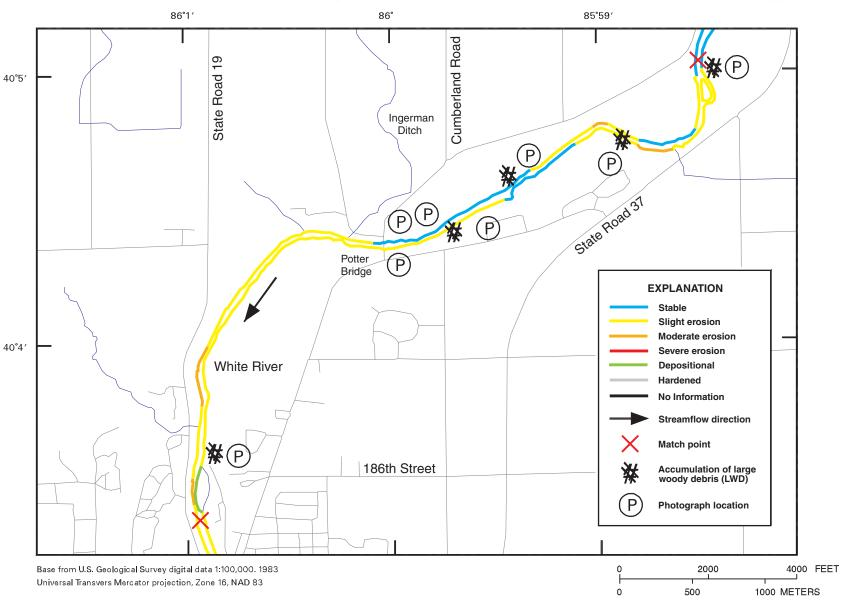
1000 METERS

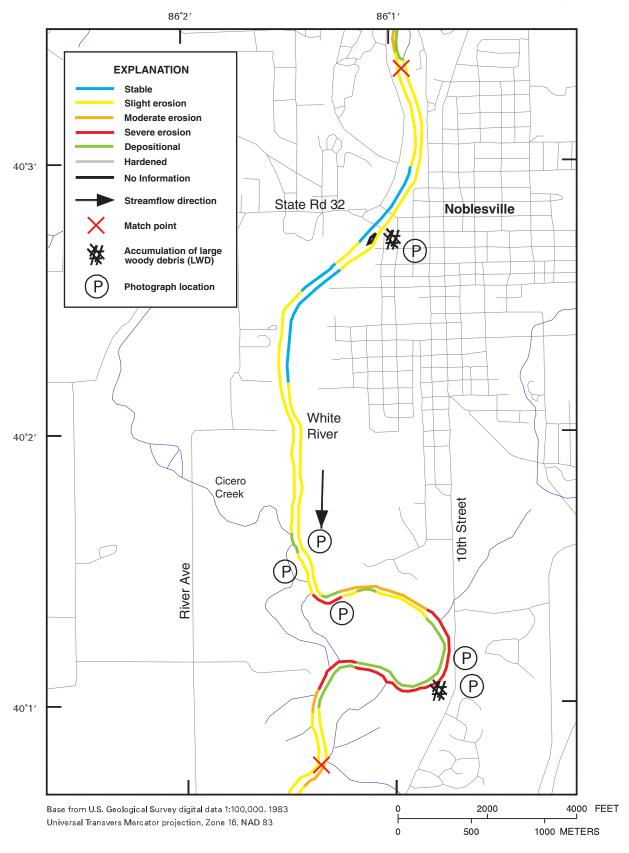


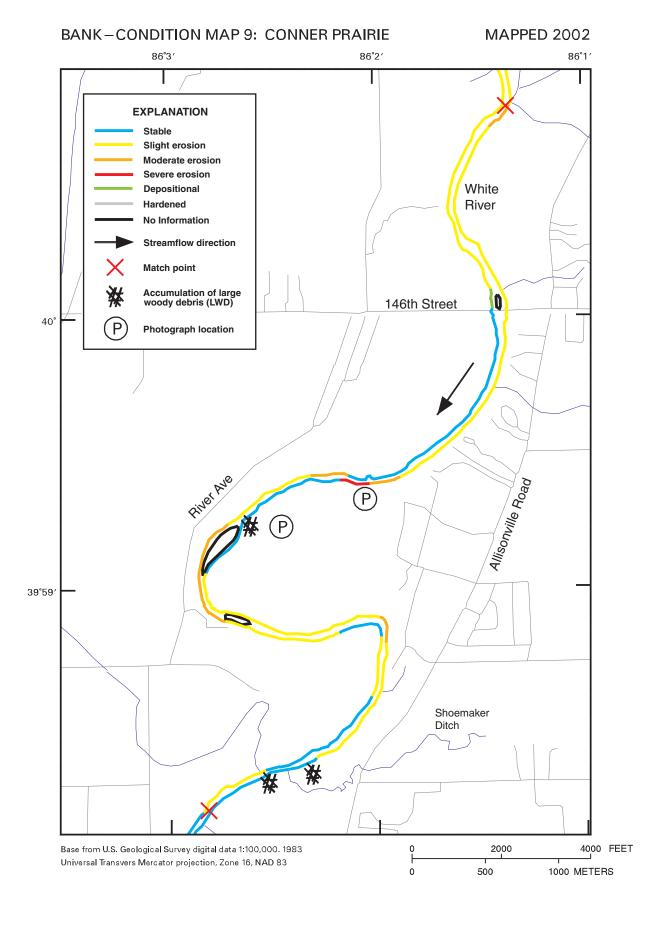


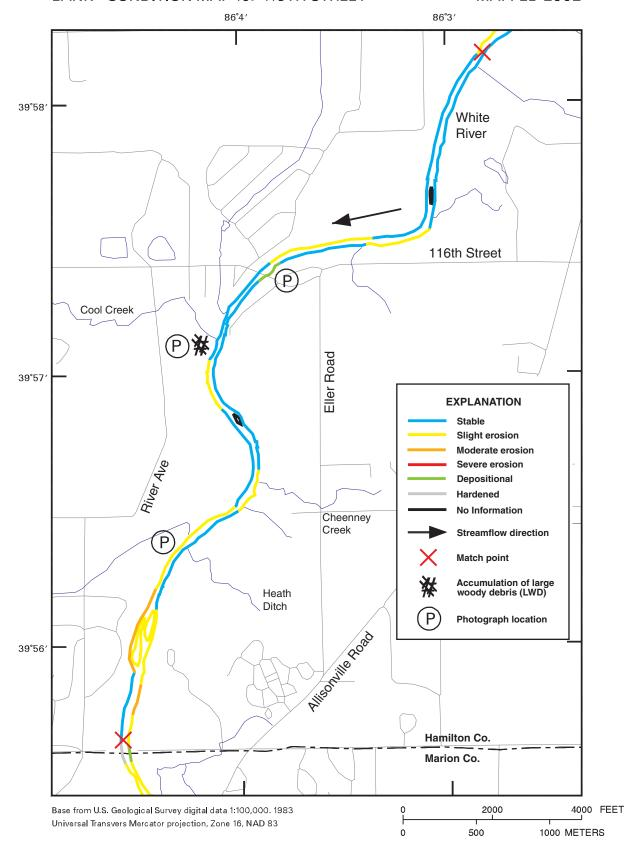


MAPPED 2002









0

500

1000 METERS

Base from U.S. Geological Survey digital data 1:100,000. 1983 Universal Transvers Mercator projection, Zone 16, NAD 83 4000 FEET

1000 METERS

0

0

2000

500

BANK-CONDITION MAP 13: ROCKY RIPPLE MAPPED 2002 86°11′ 86°10′ 86°9′ P 39°52′ Kessler Blvd. Canal White River Meridian 39°51′ Rocky Ripple 52nd Street **EXPLANATION** Stable Slight erosion Moderate erosion Severe erosion Depositional Hardened No Information Streamflow direction Match point 39°50′ Accumulation of large woody debris (LWD) Photograph location

2000

500

4000 FEET

1000 METERS

Base from U.S. Geological Survey digital data 1:100,000. 1983

Universal Transvers Mercator projection, Zone 16, NAD 83

BANK-CONDITION MAP 14: LAKE INDY MAPPED 2002 86°13′ 86°12′ 86°11′ 39°50′ White River 38th Street 39°49′ 1-65 30th Street P **EXPLANATION** Stable Slight erosion Moderate erosion 39°48′ Severe erosion Depositional Hardened No Information Streamflow direction Match point Accumulation of large woody debris (LWD) Photograph location 16th Street Dam Base from U.S. Geological Survey digital data 1:100,000. 1983 2000 4000 FEET Universal Transvers Mercator projection, Zone 16, NAD 83 500 1000 METERS